| LAYOUT 7/20/04 A.M. INST | | |
|--------------------------|--|-------------|
| INSP 2 7/21/04 - AM INST | 25 | |
| INSP 3 INSI | 26 | |
| ISSUE DATE: 6/30/2004 | PERMIT | P 520754 |
| APPROVAL DATE: 8/2/04 | INDEXED | A 515249 -J |
| | THE STATE OF THE PARTY OF THE P | |

ON-SITE SEWAGE DISPOSAL SYSTEM HOWARD COUNTY HEALTH DEPARTMENT BUREAU OF ENVIRONMENTAL HEALTH 3525-H ELLICOTT MILLS DRIVE, ELLICOTT CITY, MD 21043

INSTALL X ALTER Fogles Septic Clean, Inc PHONE NUMBER: ADDRESS: 580 Obrecht Road, Sykesville 410-795-5670 LOT NUMBER: SUBDIVISION: Twin Pines PROPERTY OWNER: D.R. Horton 3 150 Stiles Way ADDRESS: OUTLET BAFFLE FILTER REQUIRED SEPTIC TANK CAPACITY (GALLONS): 1250 COMPARTMENTED TANK REQUIRED PUMP CHAMBER CAPACITY (GALLONS): N/A NUMBER OF BEDROOMS: SQUARE FEET PER BEDROOM: 180 150 HOUSE SERVED BY PUBLIC WATER LINEAR FEET OF TRENCH REQUIRED: Trench to be 3.0 feet wide. Inlet 2.0 feet below original grade. Bottom maximum depth 4.0 TRENCHES: feet below original grade. Effective area begins at 2.0 feet below original grade. 2.0 feet of stone below distribution pipe. Run two 75' trenches on contour on each side of the d. box. Trenches will extend slightly past LOCATION: the SDA stakes. DO NOT BEGIN IF SDA IS NOT STAKED OR THE LOT LINE SHARED WITH LOT 5. BASEMENT GRAVITY SERVICE IS PROPOSED. ENSURE 100' SEP. DISTANCE FROM NOTES:

| PLANS APPROVED: | KN | DATE: | 1/15/04 |
|-----------------|----|-------|---------|

NOTES: PERMIT VOID AFTER 2 YEARS

CONTRACTOR IS RESPONSIBLE FOR SCHEDULING A PRE-CONSTRUCTION INSPECTION FOR ALL INSTALLATIONS WATERTIGHT SEPTIC TANKS REQUIRED

ALL PARTS OF SEPTIC SYSTEM SHALL BE 100 FEET FROM ANY WATER WELL UNLESS SPECIFICALLY AUTHORIZED MANHOLE RISERS REQUIRED ON ALL SEPTIC TANKS AND PUMP CHAMBERS UNLESS SPECIFICALLY AUTHORIZED CONTRACTOR RESPONSIBLE FOR COMPLIANCE WITH APPLICABLE REGULATIONS, GUIDELINES AND THE TERMS OF THIS PERMIT

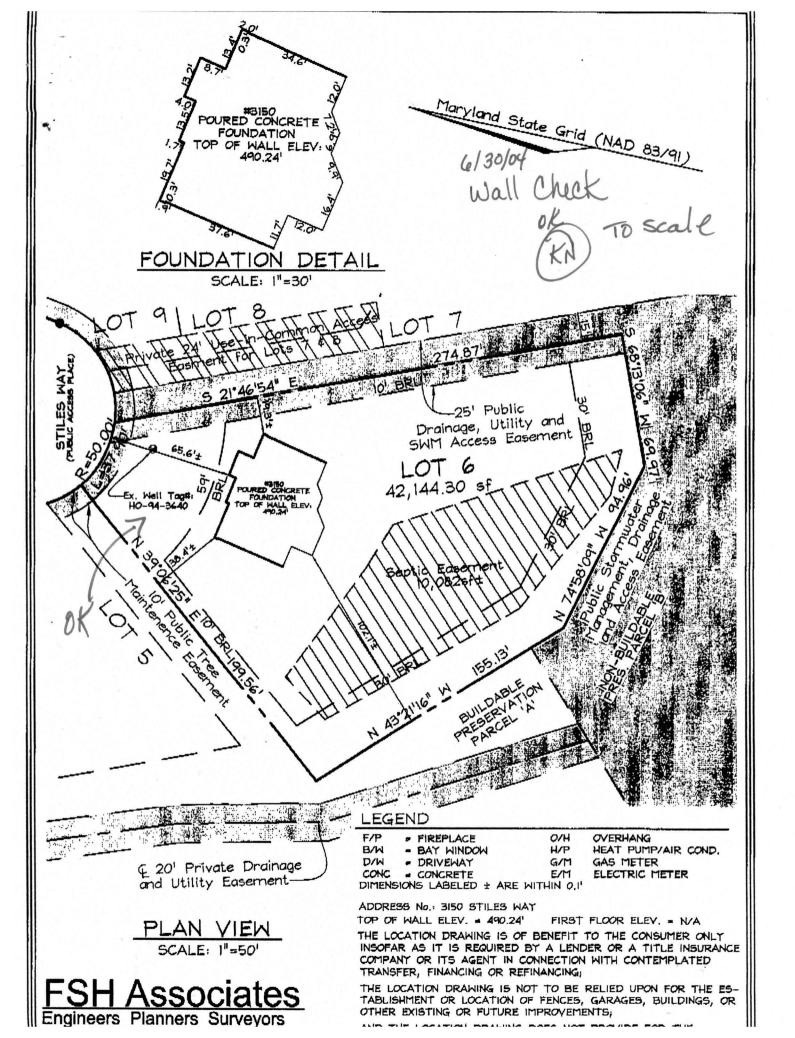
NEITHER THE HOWARD COUNTY COUNCIL NOR THE HEALTH DEPARTMENT IS RESPONSIBLE FOR THE SUCCESSFUL OPERATION OF ANY SYSTEM PERMITTEE RESPONSIBLE FOR OBTAINING FINAL APPROVAL ON THIS PERMIT

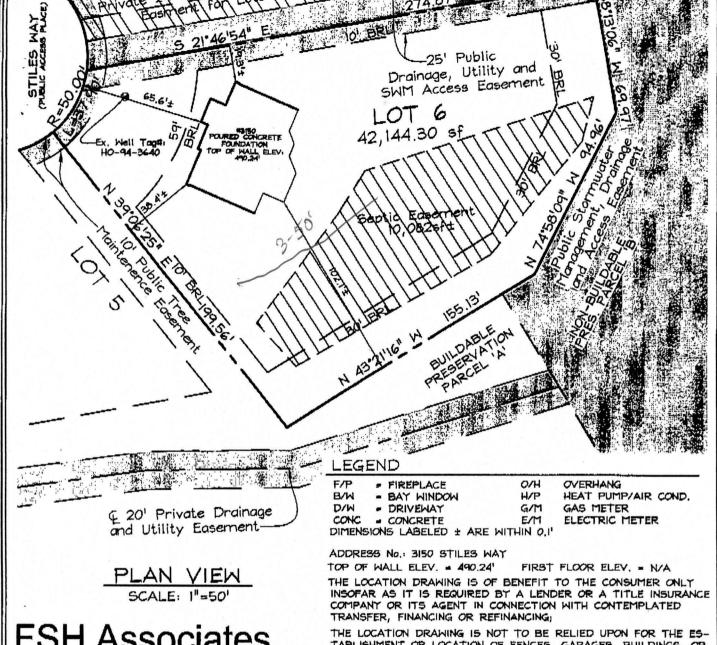
BUILDING PERMIT SIGNE 10-313-2640 FOR INSPECTION OF SEPTIC SYSTEM
DO NOT LEAVE ANY REQUEST FOR INSPECTION ON VOICEMAIL
AND RETURNED

HOLOGORIAN SOLUTION OF SEPTIC SYSTEM
AND RETURNED

NEIGHBORING WELL.S

| NOT TO SCALE | TRENCH/DRAINFIELD DATA WIDTH INLET BOTTOM 3' 2' 4'. |
|---|---|
| | NUMBER OF TRENCHES 3 |
| | TOTAL LENGTH 152 |
| | ABSORPTION AREA 456+ Siden |
| | DISTRIBUTION BOX LEVEL / |
| | DISTRIBUTION BOX BAFFLE Yes |
| 50 95 52' | DISTRIBUTION BOX PORT No |
| | SEPTIC TANK DATA |
| 50 1 10.5 | SEPTIC TANK 1 LEVEL |
| Top Trench 1' Stokes 18 8 22.5' 22.5' From Eosement 12 22.5' Stakes | CAPACITY 1250 GAI |
| Top Trench 1 225 100 | SEAM LOC TOP |
| Top Ease | TANK LID DEPTH 1-1.5 |
| Stakes / 197 | BAFFLES Yes |
| | BAFFLE FILTER |
| 4.5 | MANHOLE LOC Centa |
| | 6" PORT LOC Front |
| 3 | WATERTIGHT TEST NO |
| l'add più | SEPTIC TANK 2 LEVEL NA |
| | CAPACITYGAI |
| | SEAMLOC |
| 50,001 | TANK LID DEPTH |
| | BAFFLES |
| | BAFFLE FILTER |
| HO-94-3640 | MANHOLE LOC |
| C/11 L/ | 6" PORT LOC |
| Itiles Way | WATERTIGHT TEST |
| PRE-CONSTRUCTION 7/20/04 Contour of somewhat & | from B.P. To install |
| 3-50 trenches (BB) | |
| INSTALLATION 7/20/04 Trenches done. House cons | rection made. |
| | reeds unanhale 60 |
| 8/2/04 - Manhole & C.O. Installed (50 | |
| | |
| | |
| | |
| | BUILDING PERMIT SIGNED |
| 1,10 | AND RETURNED |
| 1 fill 11- | Dlalau |
| FINAL INSPECTOR DATE OF AF | PROVAL 8/0/04 |
| | |






<u>Associates</u>

Engineers Planners Surveyors 8318 Forrest Street Ellicott City, MD 21043 Tel:410-750-2251 Fax: 410-750-7350 E-mail: FSHAssociates@cs.com

TABLISHMENT OR LOCATION OF FENCES, GARAGES, BUILDINGS, OR OTHER EXISTING OR FUTURE IMPROVEMENTS;

AND THE LOCATION DRAWING DOES NOT PROVIDE FOR THE ACCURATE IDENTIFICATION OF PROPERTY BOUNDARY LINES, BUT SUCH IDENTIFICATION MAY NOT BE REQUIRED FOR THE TRANSFER OF TITLE OR SECURING FINANCING OR REFINANCING,

| WALL CHECK | | |
|---------------|----------------|--|
| FOUNDATION | Date: 04/20/04 | |
| FINAL | Date: | |
| DRAWN BY: | GS | |
| SCALE: | As Shown | |
| M.O. No.1 | 3211 | |



LOT 6

TWIN PINES

PLAT No. 15948 3RD ELECTION DISTRICT HOWARD COUNTY, MARYLAND