

Bureau of Environmental Health
7178 Columbia Gateway Drive, Columbia MD 21046
(410) 313-2640 Fax (410) 313-2648
TDD (410) 313-2323 Toll Free 1-866-313-6300
website: www.hchealth.org

#### Peter L. Beilenson, M.D., M.P.H., Health Officer

Thursday, October 22, 2009

**MEMORANDUM** 

To:

**FILE** 

From: Sara Sappington

Well and Septic Program

Re:

Ashleigh Knolls

Lot 33

IMPORTANT WELL INFO

The existing well on Lot 33 is located directly downhill of the shared septic system for the subdivision. At this time, a septic system has not been installed in this area. Refer to the shared septic system plans 50-3357 before approving a replacement well location.

# HOWARD COUNTY HEALTH DEPARTMENT BUREAU OF ENVIRONMENTAL HEALTH 410-313-2640

## PERMIT

SEWAGE DISPOSAL SYSTEM

DEPARTMENT OF HEALTH AND MENTAL HYGIENE

P	58588	

DISTRICT 5th

05-418534

DATE 7-29-

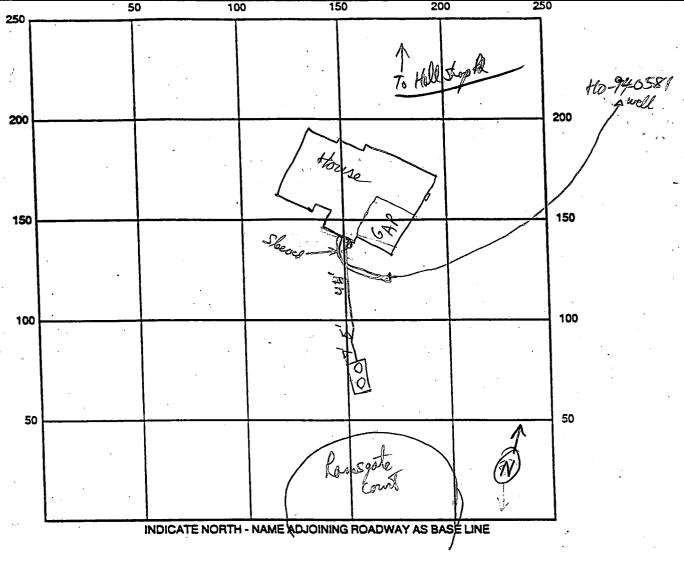
DATE SYSTEM APPROVED 12/4/

	INDEXL	٠ سي	INSPECTOR MAKES
Winchester Homes, Inc.	€ea.	IS PERMITTED TO INS	ITALL X ALTER
ADDRESS 6305 Ivy Lane, Suite	800, Greenbelt, Maryland	20770 PHONE 3	01-474-4411
SUBDIVISION_Ashleigh Knolls	LOT33	ROAD 7125 Ramsgat	e Court
PROPERTY OWNER	Winchester Homes 6305 Ivy Lane, S		
ADDRESS	Greenbelt, Maryl		
SEPTIC TANK CAPACITY: 1250	GALLONS		
NUMBER OF BEDROOMS: 4	•		
- House is served by a s	hared community septic s	system. As part of th	e general permit
for the community syst	em, items previously ins	stalled or under const	ruction include
individual septic tank	, connection from tank t	to common effluent lir	e. community
system headworks, and	shared disposal fields.		
- This portion of the se	eptic installation permi	t is strictly limited	to authorization
	o in the pump pit with as	• .	
and installation of the	ne individual house sewe	r line. Location as	per the signed
building permit site	plan, copy attached.		
- Contact Health Depart	ment for inspection befo	re covering the insta	llation.
- For the pump test 48	hour advance notice of	inspection is require	d. Where adequate
	ded, installation may pr		

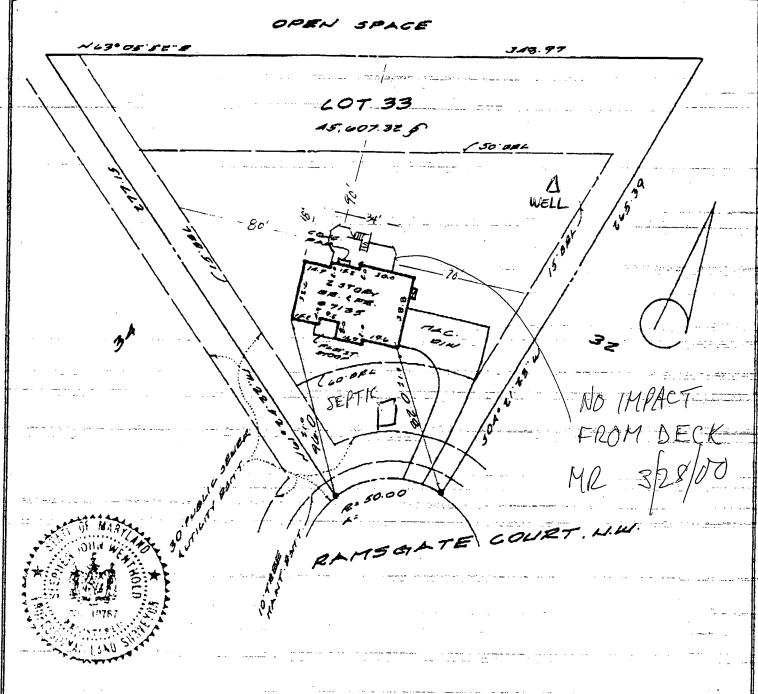
after the scheduled inspection time.

Plans Approved By:

Date:



SEPTIC TANK LEVEL	CLEANOUTS
REMARKS: House Connection Oxtomor, No W&	PI & this Time RIF8/29/99
Freminded installer H.D. der Not require	
	reuntil 8 H from 57.). Lahvised than to gravel
support there out to keep that portion gen	for DPWs inspection (that the part they're
support there onlt keep that portion gen Most concerned with all for left and sy	oste sums Test when reale 188/29/90.
11/20/97 WORK not ready, and electric	e not working at time of inspection. Jim
Miller will fax into to us when Du 12/4/97 saple haptest findly when -oks	me ket Dasses (KM/DD)
12/4/97 Septe PropTest Finilly worler, -OK	tore 4/12/4/97.
WPI -worter line OK at 4 ft PH 9/8/97	
f Pot Bas Ologo	INSPECTOR Low Mally
DATE SYSTEM APPROVED 12/9/9/	INSPECTOR LOVE 9



Date:

8-3-99

Scale: / "-50. Drn: 00.

Surveyor's Certification

Plat Book:

Plat No .:

11540

NO TITLE REPORT FURNISHED

Work Order: 99-3451

Address:

7125 RAMSGATE COURT, NW

District:

Jurisdiction: HOWARD COUNTY, MARYLAND

**LOCATION DRAWING** 

**LOT 33** 

**PHASE TWO** 

**ASHLEIGH KNOLLS** 

NOTE: This plat is of benefit to a consumer only insofar as it is required by a lender or a title insurance company or its agent in connection with contemplated transfer, financing or refinancing. This plat is not to be relied upon for the establishment or location of fences, garages, buildings, or other existing or future improvements. This plat does not provide for the accurate identification of property boundary lines, but such identification may not be required for the transfer of title or securing financing or refinancing.

I hereby certify that the survey shown hereon is correct to the best of my knowledge and that, unless noted otherwise, it has been prepared utilizing description of record. This survey is not a boundary survey and the location or existence of property corners is neither guaranteed nor implied. Fence lines, if shown, are approximate in location. This property does not lie within a 100-year flood plain according to FEMA insurance maps as interpreted by the originator unless otherwise shown hereon. Building restriction lines shown are as per available information and are subject to the interpretation of the originator,

Meridian Surveys, Inc. 811 Russell Avenue Suite #303 Gaithersburg, MD 20879 (301) 721-9400

## DWARD COUNTY REALTH DEPT. FAVIRORMENTAL REALTH

DEPARTMENT OF INSPECTIONS, LICENSES AND PERMITS 3430 COURT HOUSE DRIVE ELLICOTT CITY, MD 21043 PERMITS (410)313-2455 INSPECTIONS (410)313-1810

### HOWARD COUNTY PERMIT APPLICATION

PERMIT NUMBER B00123194

AUTOMATED INFORMATION (410) 313-3800		PLICATION   Deet		
Building Address 7/25 RAMSO	GATE Ct.	Property Owner's Name JOE FRANTZ .		
CLARKSVILLE, M.d. 21029.		Address 7125 RAMSGATE CT.		
		City Chrksville State Med Zip Code 21029.		
Census Tract Subdivision	· · · · · · · · · · · · · · · · · · ·	Home Phone 301 - 854-9931 Wol Applicant's Name & Mailing Address,	rk Phone	
Section Area	Lot	Applicant's Name & Mailing Address,	(if other than stated hereon):	
Tax Map Parcel	Grid	· ·		
Zoning Map Coordinates	Lot size		ax	
Existing Use SINGLE FAMIL		Contractor Company DECKS		
Proposed Use SAME W/ P Estimated Construction Cost \$ 80	500 .	Contact Person DAVID SILVA.		
Description of Work 2- Level		Address 6631 CEDAP	<u>la.</u>	
Deck # 1 is 16'x13		City Columbia State M	nct zip code 21044	
Deck # 2 17. 18 N	T	License No. 120 340 Phone 410 -750 -0487	ax301-596-9655	
Occupant or Tenant SAME		Engineer or Architect Company		
Contact Name		Contact Person		
Address		Address	11-2-11	
City State	Zip Code	City State	Zip Code	
Phone Fax		Phone	Fax	
BUILDING DESCRIPTION -	COMMERCIAL	BUILDING DESCRIPTION	- RESIDENTIAL	
Building Characteristics	<u>Utilities</u>	Building Characteristics	<u>Utilities</u>	
Height:	Water Supply: Public	SF Dwelling SF Townhouse Depth Width	Water Supply:Public	
No. of stories:	Private Sewage Disposal:	1st floor: 2nd floor:	Private Sewage Disposal:	
C A	Public Private	Basement:	Public Private	
Gross area, sq. ft. per floor:		Finished Basement  Unfinished Basement Crawl space  Slab on Grade	)   <del></del>	
group:	Electric Yes D No D Gas Yes D No D	No. of Bedrooms	Electric Yes□ No□ Gas Yes□ No□	
<u></u>	Heating System:	Multi-family dwellings: No. of efficiency units:	Heating System:	
Construction type:	Electric  Oil	No. of 1 BR units:  No. of 2 BR units:	Electric  Oil  Natural Gas	
Structural Steel	Propane Gas	No. of 3 BR units:	Propane Gas	
Masonry Wood Frame	Sprinkler system: N/A □	Other Structure:  Dimensions:	Sprinkler system: N/A □	
State Certified Modular	Full Partial	Footings: PST & PIER Roof:	NFPA #13D NFPA #13R	
State Certified Modular	Other Suppression # of Heads	State Certified Modular	Other:	
200		Manufactured Home		
THE UNDERSIGNED REALESTY CERTIFIES AND AGREES AS POLICIONS: (1) TO WHICH ARE APPLICABLE THERETO; (4) THAT HEYSING WILL PERFORM OF THE PROPERTY	WORK ON THE ABOVE REFERENCED PROPERTY NOT SE	ON; (2)THAT THE INFORMATION IS CORRECT; (3) THAT HE/SHE WILL ( PECIFICALLY DESCRIBED IN THIS APPLICATION; (5) THAT HE/SHE GRA	COMPLY WITH ALL REGULATIONS OF HOWARD COUNTY INTO COUNTY OFFICIALS THE RIGHT TO ENTER ONTO	
THIS PROPERTY FOR THE PURPOSE OF INSPECTION THE WORK PERMITTE	2 Au FUSTING ROTICES.	DAVID SILVA.		
Applicant's Signature	<del></del>	Print Name 3 - 28 -00 .		
Title/Company		Date	. · ·	
Check	ks payable to: DIRECTOR OF FINAL  ** PLEASE WRITE NEATLY A  - FOR OFFICE USE	ND LEGIBLY. **		
AGENCY DATE	SIGNATURE APPROVAL	DPZ SETBACK INFORMATION PR	OPERTY ID#:	
Land Development, DPZ State Highways		Rear: Pe	ing fee \$	
Building Official Dev. Engineering, DPZ /	^ 11	D.C	reise tax \$ ıb-total paid \$	
Health 3/28/00	Mark E. Riflin	All minimum setbacks met? Ad	ld'1 permit fee \$	
Fire Protection  Is Sediment Control approval required prior to	o issuance?	Is Entrance Permit required? Ba	DTAL FEES \$	
YES I NO I		,	neck # alidation #	
CONTINGENCY CONSTRUCTION	ON START:	YES D NO D		
ONE STOP SHOP:		Lot Coverage for NewTown Zone SDP/Red-line approval date	Accepted by	
Distribution of Copies- White: Building	Official Green: LDD, DPZ	Yellow: DED, DPZ Pink: He	alth Gold, SHA	

a:\permit.fru

Rev. 10/15/98

#### \*\* TRANSMIT COMFIRMATION REPORT \*\*

Journal No. : 007
Receive: 913018549988
Transmitter : HCCO ENVHEALTH
Date : Dec 10.97 14:04
Time : 00146
Mode : NORM
Document : 01 Pages
Result : 0 K

HOWARD COUNTY
BUREAU OF UTILITIES
8250 OLD MONTGOMERY ROAD
COLUMBIA, MD 21045
(410) 313-4900






Number	of Pages:	9	
, 2. m. ,22. W	or a ages:		
	A CONTRACTOR		
	(Including	this	Sheet

		ann's ans sucet)
DATE:	11/10/97	
TO:		
FAX #:	Cogiq Williams	
FROM:	Dim Miller	
COMME	NIS.	
#Editorycanics - cumplify regulation are applied a result	Pumptest for 60+33	2125 Ramsgate ct
	NOW 13 Thur	1:00 Pm
Garacter grant property and the second		
Alexandrone / (\$45) is a seminated arrange of a sample like	The second section of the section of	
Hilliagus, Sammag yan maran masakan ya ma	The state of the s	Carrier of the Control of the contro

TEL: 410-313-4919

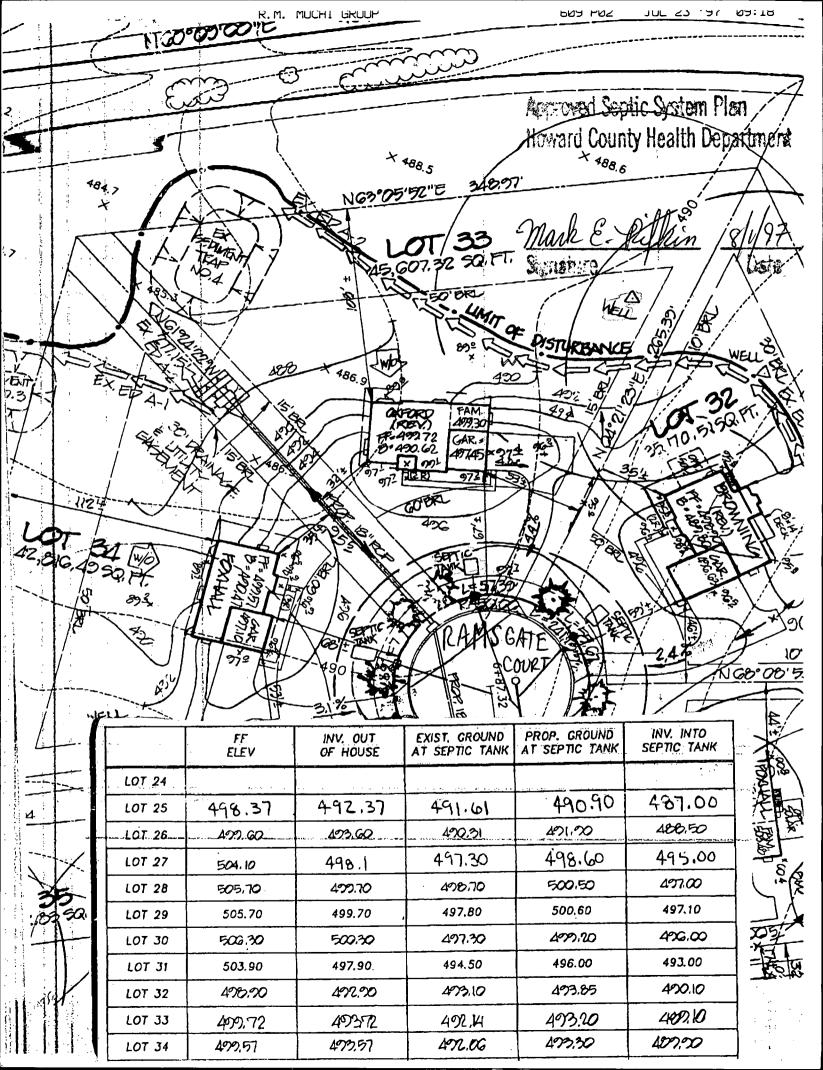
HOWARD COUNTY BUREAU OF UTILITIES 8250 OLD MONTGOMERY ROAD COLUMBIA, MD 21045 (410) 313-4900





Number of Pages: / (Including this sheet)

DATE:	12/4/97
TO:	Kim
FAX #:	2648
FROM:	Dim Miller
COMMEN	ITS: Aghleigh Knolls
	Lots 33 7125 Ramsgate Ct (Winchester)
	Lot 75 7212 Downing Ct (Winchesten
,	LOT 89 7224 WolvertonG (Mitchela Best
	Pamptestare OK for CHO
•	



c 1 2989 SEQUENCE NO. (MDE USE ONLY)	STATE OF MARYLAND WELL COMPLETION REPORT	THIS REPORT MUST BE SUBMITTED WITHIN 45 DAYS AFTER WELL IS COMPLETED.
(THIS NUMBER IS TO BE PUNCHED IN COLS. 3-6 ON ALL CARDS)	FILL IN THIS FORM COMPLETELY PLEASE PRINT OR TYPE	COUNTY NUMBER 13-
ST/CO USE ONLY DATE Received    O   P   O   6   7   5   8   13   15	ETED Depth of Well  22 3 0 26  (TO NEAREST FOOT)  26	PERMIT NO. FROM "PERMIT TO DRILL WELL"
OWNER Winchester Homes	cool -	ighland
SUBDIVISION Ashleigh Knolls	SECTION	LOT 33
WELL LOG  Not required for driven wells  STATE THE KIND OF FORMATIONS	WELL HAS BEEN GROUTED (Circle Appropriate Box)	C 3 PUMPING TEST
STATE THE KIND OF FORMATIONS PENETRATED, THEIR COLOR, DEPTH, THICKNESS AND IF WATER BEARING	TYPE OF GROUTING MATERIAL (Circle one)  CEMENT	HOURS PUMPED (nearest hour)
DESCRIPTION (Use additional sheets if needed) FROM TO check if water bearing	NO. OF BAGS 10 NO. OF POUNDS 1000 GALLONS OF WATER 50	PUMPING RATE (gal. per min.)
70PS011. 0 2 Clay 2 3	DEPTH OF GROUT SEAL (to nearest foot) from ft. to ft. to	METHOD USED TO MEASURE PUMPING RATE WATER LEVEL (distance from land surface)
6-16:14 3 50	48 TOP 52 54 BOTTOM 58  (enter 0 if from surface)  casing CASING RECORD.*	BEFORE PUMPING 9 ft.
Sand Stone 55 65	types insert appropriate STEEL CONCRETE	WHEN PUMPING 25 ft.
	below PLASTIC OTHER	TYPE OF PUMP USED (for test)  A air  P piston  T turbine
Mica 70 71	MAIN Nominal diameter Total depth CASING top (main) casing of main casing	27 27 centrifugal R rotary O (describe
Sand Stone 65 66 70 70 71 Sand Stone 75 76 V Sand Stone 76 265	TYPE (nearest inch)! (nearest foot)	27 27 Delow)
Sand Stone 76 765	60 61 63 64 666 70  EA OTHER CASING (if used)	jet Submersible
Mica 265 266 8 Flist 266 300	diameter depth (feet) inch from to	PUMP INSTALLED  DRILLER WILL INSTALL PUMP YES (NO)
Mica	S N	(CIRCLE) (YES or NO)  IF DRILLER INSTALLS PUMP, THIS SECTION
	screen type SCREEN RECORD or open hole CIT DID UIO	MUST BE COMPLETED FOR ALL WELLS.  TYPE OF PUMP INSTALLED PLACE (A,C,J,P,R,S,T,O)
	insert STEEL BRASS OPEN HOLE	IN BOX 29. 29 CAPACITY:
NUMBER OF UNSUCCESSFUL WELLS	code below PLASTIC OTHER	GALLONS PER MINUTE (to nearest gallon)  PLIMP HORSE POWER
WELL HYDROFRACTURED Yes NO	C 2 DEPTH (nearest ft.)	PUMP HORSE POWER  37  41  (nearest ft.)
CIRCLE APPROPRIATE LETTER  A WELL WAS ABANDONED AND SEALED	E 1	CASING HEIGHT (circle appropriate box and enter casing height)
MHEN THIS WELL WAS COMPLETED  E ELECTRIC LOG OBTAINED	H s 2	LAND SURFACE
P TEST WELL CONVERTED TO PRODUCTION WELL  I HEREBY CERTIFY THAT THIS WELL HAS BEEN CONSTRUCTED IN	C 23 24 26 30 32 36 R 8 3	1 delow ) foot)
ACCORDANCE WITH COMAR 26.04.04 "WELL CONSTRUCTION" AND IN CONFORMANCE WITH ALL CONDITIONS STATED IN THE ABOVE CAPTIONED PERMIT, AND THAT THE INFORMATION PRESENTED.	E 38 39 41 45 47 51 N SLOT SIZE 1 2 3	LOCATION OF WELL ON LOT SHOW PERMANENT STRUCTURE SUCH AS BUILDING, SEPTIC TANKS, AND /OR
HEREIN IS ACCURATE AND COMPLETE TO THE BEST OF MY KNOWLEDGE.  TYPE: MWD/MSD/MGD 4/1	DIAMETER (NEAREST INCH)	LANDMARKS AND INDICATE NOT LESS THAN TWO DISTANCES
DRILLERS LIC. NO.	from to	N
DRILLERS SIGNATURE	F WELL DRILLED WAS FLOWING WELL INSERT F IN BOX 68	Well 80 Q
(MUST MATCH SIGNATURE ON APPLICATION)  LIC. NO. MWD 501	MDE USE ONLY (NOT TO BE FILLED IN BY DRILLER)	0 0
ale Rolle	T (E.R.O.S.) W Q	2/8
SITE SUPERVISOR (sign. of driller or journeyman responsible for sitework if different from permittee)	TELESCOPE LOG OTHER DATA CASING INDICATOR	PAMS GATE CT.
	COUNTY	❸

٠ س

age	 of	
<sup>©</sup> Date		



#### FIELD DATA SHEET HOWARD COUNTY WELL YIELD TEST

Well Permit No. HO - 94-058/ Location of property (road) Ramsian Company	Court
Subdivision Ashleigh Knolls	Lot 33 Block Plat Sec.
Well Driller G. Easterday	Owner Winchester Homes
Depth of well $300$ $6/2$ $\alpha$ Distance of measuring point (M.P.) about the Static water level (S.W.L.) below M.P.	ie ground
I. High rate pumping reservoir drawdown	
Time pump started $6.000000$ Total time $15.00000$ to reach pumping	Pumping rate Spiral state water level Spiral ft. below M.P.

#### II. Recovery pump test data - observations to be recorded every 15 minutes

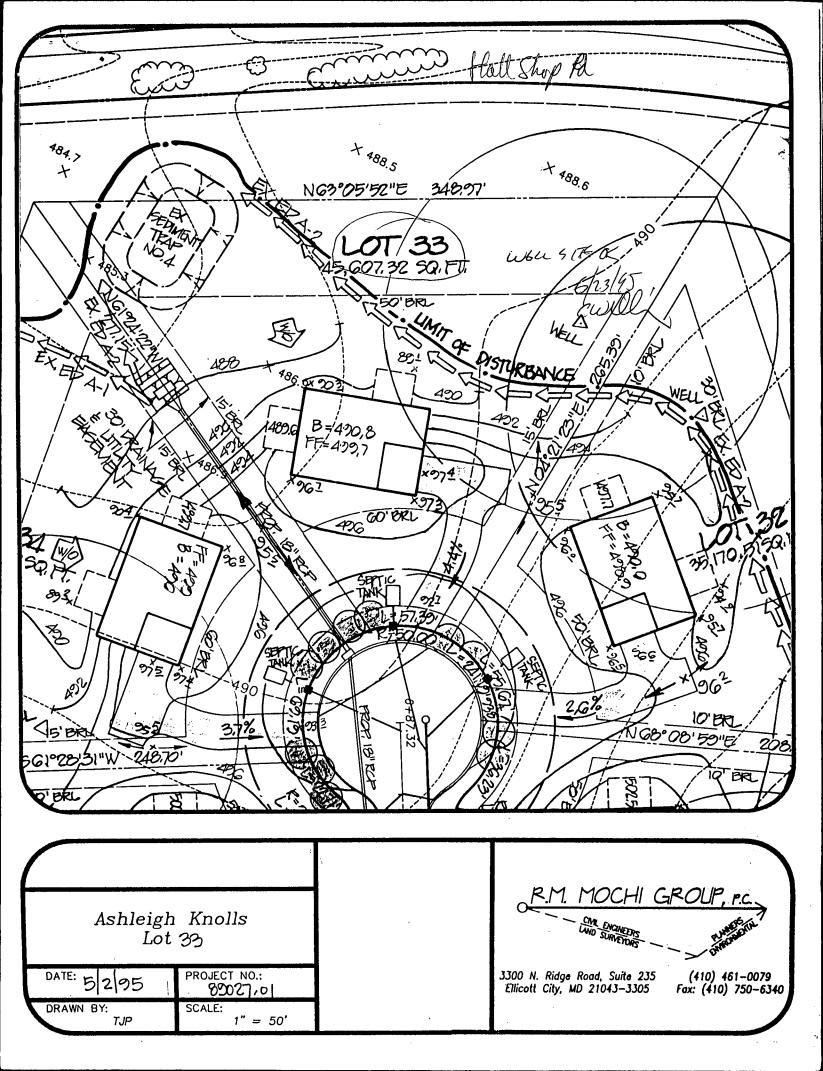
TIME (in 15 minute in- tervals	WATER LEVEL below M.P.	PUMPING RATE time to fill \$ gallon bucket	FLOW METER READING (if used)	CALCULATED FLOW (gallons per minute)
6:15 AM	60	6500	Not USED	10 5500
6:30 ANT	60	6sec.	Not USED	10 5000
GUISTARI	60	6-24-	10 H 11580	111.1
2100 13 11	Cic."	2,000	NI CLOSE 10	1. 1. Sylver
7/15 AM	60	Core.	Not useiz	15 414
2/30 Ans	60	6 Soc.	Not used	10 5,000
71115 AM	60	6 500	wat usets	10 3101
8100 pm	Go	G 5000	pode cisto	10 Sus
8:15 Am	60	6 Ser.	NJ3/ 61588	1. GPM
8:30 AM	Go	650	not user	12-322
BILLS HIM	Go	5 30	mod well.	100 (100)
G'DU AIL	5.0	652C.	16.8° U/521)	10'500
GUSAM	60	<u>G</u> Sec.	Not USED	10 3 211)
				J
		Pump 8th	+ 290 St	

HD-224

		Control of the Contro	A TOTAL CONTRACTOR OF THE PROPERTY OF THE PROP	<ul> <li>Seeper plant conserved the section of the control of control of control of the section of the control of the section of the sect</li></ul>	The state of the s	STATE USE INDUSTRIES JESSUP, MD 20794
F	-			EMERGENCY/TEMP NO. IF ANY		W 50695-5-17-95
	В	1 9091	SEQUENCE NO. (DP USE ONLY)		MARYLAND	STATE PERMIT NUMBER
·	1.	THIS NUMBER IS TO			ERMIT TO DRILL WELL	
		IN COLS. 3-6 ON ALL		please pr	int or type	<sup>70</sup> fill in this form completely <sup>79</sup>
		Date Received (APA	į.		B 3	LOCATION OF WELL
	. ?	10/15/17/17/15	OWNER INFORM	IATION	HOWARDI	
-	٠.	WINCHE	CTER HO	MES	8 COUNTY	21
		15 Last Name	Owner	First Name 34	23 SUBDIVISION	SH KWOLLD 1 1 42
		36	Street or RFD	55	SECTION	LOT <b>3</b> [3]
		GREENB	ELT Town 7	MD Z0 7 7 0 0 State 72 Zip 76	HUSAVAW	
		DRILLER INFOR		MSD/MGD/MWD	52 NEAREST TOWN MILES FROM TOWN (ente	or O if in Journ [/]
		George F. Ea.	sterday	77 License No. 80		73 76 77 78
		L. Franklin	Easterday, Inc.	77 Electrice No. 66	B 4	RAMS FEATS CE
		Firm Name 9265 Brown Ci	hurch Rd., MT. A	iry. Md. 21771	DIRECTION OF WELL FROM TOWN (CIRCLE BOX)	11 NEAR WHAT ROAD 30
		Addréss	& CH	us 5-17-95		NORTH (N)
	1	Signature Signature	4. Curline	Date		ON WHICH SIDE OF ROAD (CIRCLE APPROPRIATE BOX) (CIRCLE APPROPRIATE BOX)
	В	2	WELL INFORMATION	٧		34 / 2 0 37 SOUTH
	1	APPROX. PUMPING F	RATE (GAL. PER MIN.)		TOWN E	DISTANCE FROM ROAD
		AVERAGE DAILY QUA	NTITY NEEDED	12		ENTER FT OR MI 7 38 39
		(GAL. PER DAY)	14 14	20	8-0 S 8-9	TAX MAP: 40 BLK: 12 PARCEL 194
		USE FOR	WATER (CIRCLE APPR	OPRIATE BOX)		NOT TO BE FILLED IN BY DRILLER
		D HOME (SINGI	E OR DOUBLE HOUSEH	OLD UNIT ONLY)	11 0	HEALTH DEPARTMENT APPROVAL
		FARMING (LIVIRIGATION)	ESTOCK WATERING & AC	GRICULTURAL	Howard COUNTY NAME	COUNTY NO.
		INDUSTRIAL,	COMMERCIAL, STATE AN		STATE	,
			UIRES APPROPRIATION P RIVATE WATER COMPANY		SIGNATURE	INSERT S 41
			ON PERMIT AND STATE I		662395 43 C	O SIGNATURE / EXPLOATE
-	٠.	TEST, OBSER	IVATION, MONITORING (M	AY REQUIRE	NORTH // RED O O	The same of the sa
		APPROPRIATI	ON PERMIT)		GRID 50	55 57, 63
		APPROXIMATE DEPT	H OF WELL 300	FEET	BOX & LOCATE WELL _	ES OF 7/27/95
		AFFROXIMATE DELT	24	28	WITH AN X SOURCES OF DRILLING	WATER NO (NSP.
		APPROXIMATE DIAMI	ETER OF WELL 6	NEARESTINCH	wells	, , , , , , , , , , , , , , , , , , ,
				<u> </u>	2.	
		ME I	HOD OF DRILLING (d	urcle one)  Jetted & <u>DRIVEN</u>	3.	
	عم	37 AIR-ROTary		ROTARY (Hydraulic Rotary)	WRITE THE BOX NUMB FROM THE MAP HERE	SEH .
	. •	CABLE	<u>REV</u> erse <u>-ROT</u> ary	<u>DR</u> ive- <u>POINT</u> .		
i	•	other			E 8110	2
			CEMENT OR DEEPEN		N 4809	<b>✓</b> 000 000
	,		CIRCLE APPROPRIATE B ILL NOT REPLACE AN EXIS	•		OW SHOWING LOCATION OF WELL IN TOWNS AND ROADS AND GIVE
e t <sub>err</sub>	. (	THIS WELL W	ILL REPLACE A WELL THA		1	TO NEAREST ROAD JUNCTION
		39 S THIS WELL W	AND SEALED ILL REPLACE A WELL THA CONTACT LOCAL APPROVI	T WILL BE USED AS NG AUTHORITY FOR	N A	
			TANDBY WELLS	WELL	T	
		0	ILL DEEPEN AN EXISTING OF WELL TO BE REPLACEI		li joh land	0
		/IE AV/AH ARLEV	11	52	NIGHTIPIKO	
	•	Not to b	e filled in by driller (OEP	USE ONLY)	A TOTAL STORY OF THE STORY	e 1 51 as
		APPROP. PERMIT NU	· · · · · · · · · · · · · · · · · · ·	AP	THALL SHO	The soul
		IN H( )	S PERMIT No.	99-0581		Moorland Rd
		SPECIAL CONDITION	IS.	73 74 75 76 77 78 79	3	
		U. CUME CONDITION	NOTE = APPROVING A		PARATE SHEET IF NEEDED =	
				Company of the Company of Company	OUNTY	

Page of	brank (3 pre)	Nollit	Review 9-26-95 Ok-8
rage	1130 C3	100	
Date	6 - 95		

		FIELD DATA S HOWARD COUNTY WELL		
Ioll Permit No	HO - 94-05		·.	
ell Felmat No. Ocation of Droi	perty (road)	Rams Court		
uhdivision /	Ashleigh Knolls	Lot	33 Block Pl	atSec
ell Driller	G. Easterday	Owne	er Winchester Homes	
				1
Distance	well	int (M.P.) above gr L.) below M.P.	cound	
. High rate	pumping reser	voir drawdown		
Time pump	started	reach numning water	Pumping rateft	. below M.P.
			recorded every 15 mi	
	WATER LEVEL		FLOW METER READING	
minute in-	below M.P.		(if used)	(gallons per
tervals		gallon bucket		minute)
•				
			ļ	
			<u></u>	
		<u> </u>		
<u> </u>	<del>                                     </del>			
		<del> </del>		
4				
	<del> </del>			
		<del></del>	+	



#### **APPLICATION**

3430 COURT HOUSE DRIVE, ELLICOTT CITY, MARYLAND 21043

HOWARD COUNTY;
PERMIT APPLICATION
DEPARTMENT OF INSPECTIONS, LICENSES & PERMIT

The state of the s	SERIAL NUMBER
25	Bre107113
	B00/07//3

BUILDING ADDRESS (HOUSE NO., STREET, TOWN OR AREA)	GRADING/SEDIMENT CONTROL DESCRIPTION OF WORK AUTHORIZED  SOP #  DESCRIPTION OF WORK AUTHORIZED  SOLUTION OF WORK AUTHORIZED  SOLUTION OF WORK AUTHORIZED		
Charliville No story 3/196			
SUB DIVISION SEC. AREA BLOCKNO. LIBER FOLIO  ZONE ZONE MAP ELEC. DIST: CENSUS TR	4 88 30 36 60 81		
OWNER NAME AND ADDRESS PHONE NO.			
Window hores 3 Ph	SIZE OF BLDG. FRONT DEPTH HEIGHT		
Canada Company South Control C	-60's 3xts 510's		
Grindell 11 (1. 1000) (301) (154 441)	60 1 58 A		
OCCUPANT'S NAME AND ADDRESS PHONE NO.	TYPE OF BLDG. AREA VOLUME ROOF		
사용 사용 사용 사용 기계	B. ROOMS 1937 19370 1393 13930		
ARCHITECT OR ENGINEER'S NAME AND ADDRESS PHONE NO.	BATHS FIREPLACES / LITE 16/920		
	FOOTINGS FOUNDATION S. WALLS		
10129 A DIA AMA AIC A 20101	THE THE PERSON OF THE PERSON O		
工艺学的企业,但是这种特殊的一种,但是一个一个一个一个一个一个一个一个一个一个一个一个一个一个一个一个一个一个一个	White the second of the second		
CONTRACTOR'S NAME AND ADDRESS PHONE NO.	WATERINELISEWER/SEPTIC GAS ELECTRICITY TYPE OF HEAT AC		
Variable state of the state of	AND AND X X X X X X X X X X X X X X X X X X X		
	I have carefully examined and read this application and know the same is true and correct and that is doing this work, all provisions of Howard County Ordinances and the State		
EXISTING USE PROPOSED USE	Laws of Maryland will be complied with, whether specified or not; and I will notify the Department of Inspections, and Permits twenty-four hours in advance when I am ready for		
V1.5.21 - 2.5.21   2.5.21   1.5.21	the inspections called for elsewhere in the application; and that no work will be covered up until such inspections have been compiled with.		
EST. CONSTRUCTION COST LICENSE NUMBER PERMIT FEE	SIGNATURE 25		
W/S CODE	SEONLY()。在这种一个企业和自然处理的概念实践的可能。		
DISTANCE IN FEET FROM R/W LINE TO FRONT BUILDING LINE	FUNCTION DATE SIGNATURE APPROVAL  ZONING/PLANNING X		
SIDE YARD	SHA Y		
(DISTANCE IN FEET FROM SIDE BLDG. LINE TO SIDE PROPERTY LINE)  TO SIDE BUILDING LINE	SEDIMENT/GRADING X		
DISTANCE IN FEET, REAR YD. REQUIRING SET	BUILDING OFFICIAL X		
CORNER LOI ONLY)	WATER & SEWER		
Check payable to: DIRECTOR OF FINANCE OF HOWARD COUNTY	HEALTH DEPT ME 1/97 MANGE 4/16		
CAUTION	FIRE PROTECTION		
To begin construction before a permit placard has been issued			
and displayed on the job is a violation of the law.  Use and occupancy permit must be applied for two weeks	the property of the control of the c		
established for two weeks sectors it will be issued.			
REPORTANT: PLEASE SHOW ZIP CODES AND AREA CODES WHEREVER REQUIRES	APPROVED DATE Distribution of Copies: Yellow - Engineering White - Building Official Pink - Health Dept Green - Planning & Zoning Gold - S.H.A		