## DESCRIPTION

PARCEL OF LAND WILLED TO ANALY ANN WAINWRIGHT NORRIS, DAUGHTER OF SARAH G. WAINWRIGHT, WIDOW AND THE DECEASED HENRY R. WAINWRIGHT FIFTH ELECTION DISTRICT HOWARD COUNTY, MARYLAND

foot wide right of way for use in common with others entitled thereto, said right of way extending in an easterly and southeasterly direction to the west edge of Maryland State Route 108, thence binding along the westernmost outlines of the last mentioned 30 foot wide right of way

South 09° 37' 00" West 15.00 feet to the centerline of the aforesaid 20 foot wide right of way described in the above first mentioned deed, thence binding reversely along the Ninth through the First Lines of said 20 foot wide right of way as now surveyed the nine (9) following courses and distances, viz.:

- (1) North 87° 36' 26" West 106.95 feet,
- (2) South 89° 18' 00" West 165.42 feet,
- (3) North 81° 49' 00" West 316.18 feet,
- (4) North 51° 22' 00" West 64.94 feet,
- (5) North 00° 41' 00" West 35.66 feet,
- (6) North 32° 16' 00" East 39.08 feet,
- (7) North 15° 48' 00" East 95.08 feet,
- (8) North 39° 53' 00" West 104.92 feet, and
- (9) North 84° 03' 00" West 31.80 feet to the point of beginning, containing 5.291 acres of land more or less.

SUBJECT TO AND TOGETHER WITH the following right of ways for use in common with others entitled thereto as a means of ingress and egress to and from Maryland State Route 108, namely:

(1) Two right of ways, one 20 feet wide and one 30 feet wide more particularly described in a deed dated April 1, 1974 recorded among the aforesaid Lane Records in Liber C.M.P. 677 at Folio 175 which was conveyed by Sarah G. Wainwright,

Widow, to Terry Lee Wainwright Dean and William Irvin Dean, her husband.

PURDUM AND JESCHKE.
ENGINEERS AND LAND SURVEYORS

1023 NORTH CALVERT STREET, BALTIMORE, MARYLAND 21202

Page 2 of 3

June 20, 1977

HOWARD COUNTY CIRCUIT COURT (Land Records) [MSA CE 53-909] CMP 923, p. 0727

. 54

#### DESCRIPTION

PARCEL OF LAND WILLED TO LIBEROS 3 FOLIO728
HARY ANN WAINWRIGHT NORRIS
DAUGHTER OF SARAH G. WAINWRIGHT, WIDOW
AND THE DECEASED HENRY R. WAINWRIGHT
FIFTH ELECTION DISTRICT
HOWARD COUNTY, HARYLAND

(2) A 30 foot wide right of way more particularly described in a deed dated December 4, 1970 recorded among the aforesaid Land Records in Liber C.M.P. 547 at Folio 343 which was conveyed by Sarah G. Wainwright, Widow, to James Timko and Sarah Louise Timko, his wife.

BEING a part of the firstly, secondly and thirdly described parcels of land which by deed dated October 6, 1944, recorded among the aforesaid Land Records in Liber B.M.Jr. 183 at Folio 27 was conveyed by John J. Miller and Frances L. Miller, his wife, to Henry R. Wainwright, Jr. and Sarah G. Wainwright, his wife.

LESS AND EXCRPTING, however, all of that portion of the aforesaid lot of ground which lies outside of the boundaries of that certain tract of land designated as "First Parcel" in that certain deed dated October 6, 1944 from John J. Miller and Frances L. Miller, his wife to llenry R. Wainwright, Jr., and Sarah Graham Wainwright, his wife and recorded in the Land Records of Noward County, Maryland in Liber B.M.Jr. 183, folio 27

PURDUM AND JESCHKE.
Engineers and Land Surveyors

1023 NORTH CALVERT STREET, BALTIMORE, MARTLAND 2120

Page 3 of 3

June 20, 1977

## LIBER0923 FOLI0729

TOGETHER with the buildings thereupon, and the rights, alleys, ways, waters, privileges, appurtenances and advantages thereto belonging, or in anywise appertaining. TO HAVE AND TO HOLD the said described lot of ground and premises to the said ---- MARY ANN NORRIS ---her personal representatives/successors and assigns , in fee simple. AND the said party of the first part hereby covenants that she has not done or suffered to be done any act, matter or thing whatsoever, to encumber the property hereby conveyed; will warrant specially the property hereby granted; and that she will execute such further assurances of the same as may be requisite. WITNESS the hand and seal Test: Mary Cinn Moreis \_\_(SEAL) STATE OF MARYLAND, In my Grundel to, to wit: 426 I HEREBY CERTIFY, That on this day of seventy-eight in the year one thousand nine hundred and the subscriber, a Notary Public of the State aforesaid, personally appeared SARAH G. WAINWRIGHT is/xbe subscribed to known to me (or satisfactorily proven) to be the person whose name executed the same for the purposes the within instrument, and acknowledged that she therein contained, and in my presence signed and sealed the same.

mais de Reese + Carney, Seg. E. C. md.

■ 灸

IN WITNESS WHEREOF, I hereunto set my hand and official seal.

My Commission expires:

July 1, 1982

HOWARD COUNTY CIRCUIT COURT (Land Records) [MSA C5.53-909] CMP 823; p. 07295

DEED - FEE SIMPLE - INDIVIDUAL GRANTOR - LONG FORM

9312

1	his Dee	d, MADE	THIS	4th	day of	· c	ctober			
in	the year on	e thousand	nine hund	lred and	seventy-6	ight		by and	l between	
			SARA	H G. W	AINWRIGHT,	WIDOW	·			
of	Howard	County, Maryland						of the first part, and		
			MARY	ANN N	ORRIS					
01	the second	part.								

Witnesseth, That in consideration of the sum of zero dollars, this conveyance being a gift,

the said SARAH G. WAINWRIGHT, Widow of Henry R. Wainwright, Jr.

dues grant and convey to the said MARY ANN NORRIS, her

personal representatives/successors and assigns

in fee simple, all

SEE SCHEDULE A ATTACHED HERETO AND INTENDED TO BE A PART HEREOF

RECO FEE 17.00 DEED 9342 # #11588 C464 ROL TW:20 HD1/18/79

A CAN

#### SCHEDULE A

### **:DESCRIPTION**

PARCEL OF LAND WILLED TO
MARY ANN WAINWIRGHT NORRIS,
DAUGHTER OF SARAH G. WAINWRIGHT, WIDOW
AND THE DECEASED HENRY R. WAINWRIGHT
FIFTH ELECTION DISTRICT
HOWARD COUNTY, MARYLAND

BEGINNING for the same at a point at the end of the First Line of that parcel of land which by deed dated April 1, 1974 recorded among the Land Records of Howard County, Maryland in Liber C.M.P. 677 at Folio 175 was conveyed by Sarah G. Wainwright, Widow, to Terry Lee Wainwright Dean and William Irvin Dean, her husband, said point being the centerline of a 20 foot wide right of way for use in common with others entitled thereto as described in the abovementioned deed, and running thence binding reversely along part of the First Line of the abovementioned deed as now surveyed, North 11° 59' 00" East 81.39 feet to a point thereon at the end of the Second Line of that parcel of land which by deed dated December 4, 1970 recorded among the aforesaid Land Records in Liber C.M.P. 547 at Folio 343 was conveyed by Sarah G. Wainwright, Widow, to James Timko and Sarah Louise Timko, his wife, thence binding reversely along said Second Line, as now surveyed,

South 89° 11' 00" East 638.70 feet to a point in the centerline of a 30 foot wide right of way for use in common with others entitled thereto and to a point on and distant 162.28 feet from the beginning of the Fourth Line of that parcel of land which by deed dated April 28, 1950 recorded among the aforesaid Land Records in Liber M.W.B. 216 at Folio 490 was conveyed by Henry R. Wainwright, Jr. and Sarah Graham Wainwright, his wife, and John J. Miller and Frances L. Miller, his wife, to John L. Carter and Alice D. Carter, his wife, thence binding along the centerline of said 30 foot wide right of way and reversely along part of the Fourth Line and reversely along the Third Line of the above last mentioned deed the two (2) following courses and distances, viz.:

- (1) South 11° 59' 00" West 162.28 feet and
- (2) South 16° 49' 00" East 239.20 feet to the northernmost edge of a 30

PURDUM AND JESCHKE. Page 1 of 3

1023 NORTH CALVERT STREET, BALTIMORE, MARYLAND 2120

1.23

# DESCRIPTION 0923 FOLIO732

PARCEL OF LAND WILLED TO HARY ANN WAINWRIGHT NORRIS, DAUGHTER OF SARAH G. WAINWRIGHT, WIDOW AND THE DECEASED HENRY R. WAINWRIGHT FIFTH ELECTION DISTRICT HOWARD COUNTY, MARYLAND

foot wide right of way for use in common with others entitled thereto, said right of way extending in an easterly and southeasterly direction to the west edge of Maryland State Route 108, thence binding along the westernmost outlines of the last mentioned 30 foot wide right of way

South 09° 37' 00" West 15.00 feet to the centerline of the aforesaid 20 foot wide right of way described in the above first mentioned deed, thence binding reversely along the Ninth through the First Lines of said 20 foot wide right of way as now surveyed the nine (9) following courses and distances, viz.:

- (1) North 87° 36' 26" West 106.95 feet,
- (2) South 89° 18' 00" West 165.42 feet,
- (3) North 81° 49' 00" West 316.18 feet,
- (4) North 51° 22' 00" West 64.94 feet,
- (5) North 00° 41' 00" West 35.66 feet,
- (6) North 32° 16' 00" East 39.08 feet,
- (7) North 15° 48' 00" East 95.08 feet,
- (8) North 39° 53' 00" West 104.92 feet, and
- (9) North 84° 03' 00" West 31.80 feet to the point of beginning, containing 5.291 acres of land more or less.

SUBJECT TO AND TOGETHER WITH the following right of ways for use in common with others entitled thereto as a means of ingress and egress to and from Maryland State Route 108, namely:

(1) Two right of ways, one 20 feet wide and one 30 feet wide more particularly described in a deed dated April 1, 1974 recorded among the aforesaid Lane Records in Liber C.M.P. 677 at Folio 175 which was conveyed by Sarah G. Wainwright,

Widow, to Terry Lee Wainwright Dean and William Irvin Dean, her husband.

PURDUM AND JESCHKE.
ENGINEERS AND LAND SURVEYORS

1023 NORTH CALVERT STREET, BALTIMORE, MARYLAND 21202

Page 2 of 3

June 20, 1977

Litë.

## LIBERO923 FOLIO734

Mail 96 Reese + Carrey Seg.

182

July 1, 1982

### DESCRIPTION

MARY ANN WAINWRIGHT NORRIS

DAUGHTER OF SARAH G. WAINWRIGHT, WIDOW
AND THE DECEASED HENRY R. WAINWRIGHT
FIFTH ELECTION DISTRICT
HOWARD COUNTY, MARYLAND

(2) A 30 foot wide right of way more particularly described in a deed dated December 4, 1970 recorded among the aforesaid Land Records in Liber C.M.P. 547 at Folio 343 which was conveyed by Sarah G. Wainwright, Widow, to James Timko and Sarah Louise Timko, his wife.

BEING a part of the firstly, secondly and thirdly described parcels of land which by deed dated October 6, 1944, recorded among the aforesaid Land Records 'in Liber B.M.Jr. 183 at Folio 27 was conveyed by John J. Miller and Frances L. Miller, his wife, to Henry R. Wainwright, Jr. and Sarah G. Wainwright, his wife.


LESS AND EXCEPTING, however, all of that portion of the aforesaid lot of ground which lies outside of the boundaries of that certain tract of land designated as "Third Parcel" in that certain deed dated October 6, 1944 from John J. Miller and Frances L. Miller, his wife to Henry R. Wainwright, Jr., and Sarah Graham Wainwright, his wife and recorded in the Land Records of Howard County, Maryland in Liber B.M.Jr. 183, Jolio 27

PURDUM AND JESCHKE, ENGINEERS AND LAND SURVEYORS 1023 NORTH CALVERY STRELY, BALTIMORE, MARYLAND 2120

Page 3 of 3

June 20, 1977

[::



SE-SIMPLE DEED - CODE - Clis or County - M

any 4.1965 1945 The 2319

This Deed, Made this \_ /4th \_

day of July

, of the first part, and

in the year one thousand nine hundred and sixty-five ; by and between SARAH GRAHAM WAIRWRIGHT, Widow,

Of Howard County, State of Maryland, Grantor
HENRY R. WAINWIGHT, 3rd., Grantee,
of the second part.

Witnesseth, that in consideration of the sum of One Dollar (\$1.00) and other good and valuable consideration the receipt of which is hereby acknowledged. the said SARAH GRAHAY WAINWRIGHT, Widow,

does hereby grant and convey unto the said HENRY R. WAINWRIGHT, 3rd., her son, his

heirs and assigns,

in fee simple, ali

that lot(s) of ground, situate, lying and being in

the Fifth Election District of Howard County near the village of

Highland

, State of Maryland, and described as follows, that is to say:-

Beginning for the same at an iron pipo now set at 325.53 feet on the second or North 46-1/4 degree West 68 perches line of the secondly described parcel of land, the lend herein described being a part thereof, which by deed dated October 6, 1944 and recorded among the Land Records of Noward County in Liber No. 183, folio 27, etc., was granted and conveyed by John J. Miller and wife to Henry R. Wainwright, Jr., and wife, and running roversely with a part of the said line, as now surveyed to True Meridian, (1) South 29 degrees CO minutes East 325.53 feet to a stone heretofore set at the beginning point of that land which by deed dated April 6, 1941 and and recorded among the said Land Records in Liber No. 170, folio 42, etc., was granted and conveyed by John J. Millor, et al, to L. Fred Weisinger and wife, thence running with a part of the first line of the said convoyance to Meisinger, (2) South O degrees 36 minutes West 356.10 feet to an iron pipe now set thence with a line of division now made, (3) South 82 degrees 57 minutes West588.30 feet, passing over an iron pipe now set on the Eastern margin of a thirty foot wide right-of-way, to a point in the center line of said right-of-way, the said right-of-way having been granted for use in common with others by which deed dated October 27, 1949 and recorded among the said Land Records in Liber No. 213, folio 291, etc., was granted and conveyed by Henry R. Wainwright, Jr., et al, to Arthur J. Cussen and wife, thence running with the center line of the said right-of-way, (4) North 25 degrees 53 minutes East 197.51 feet to an iron pipe now set at a point 918.62 feet on the escend or South 46 degrees 40 minutes 40 seconds East 934.08 foot line of the said second line to the end thereof, (5) South 49 degrees 26 minutes East 15.46 feet to an iron pipe now set, thence running with the third outline of the said convoyance to Cussen, (6) North 27 degrees 12 minutes East 533.83 feet to the point of

130 mg: 161

# 1018 4:39 mil 162

the beginning, containing 5,000 acres of land more or less.


TOGETHER with the rights-in-common with others to the use of a 30 foot wide right-of-way contered along the fourth line of the land herein described and thence running from the origin of the said fourth line the two following courses and distances. (1) Scuth 09 degrees 01 minute East 181.00 feet, (2) South 22 degrees 55 minutes West 217.27 feet to an iron pipe heretofore set in the center line of the said right-of-way the said point being at the end of the fourth or North 55 degrees 50 minutes East 430.00 feet line of that land which by deed dated July 19, 1957 and recorded among the said Land Records in Liber No. 302, folio 91, etc., was granted and conveyed by Henry R. Wainwright, Jr. and wife to Robert M. Koore, et al, tegether with the right in common to the use of the said thirty foot wide right-of-way to the Clarkaville Pike.

BEING a portion of all that land described in a deed dated Cotober 6, 1914 and recorded among the Land Records of Howard County in Liber B. M. Jr., No. 183, folio 27, which was granted and conveyed by John J. Miller and Frances L. Miller, his wife, unto Henry R. Wainwright, Jr., and Sarah Graham Wainwright, his wife, as tenants by the entireties, in fee simple; the said Henry R. Wainwright, Jr., heretofore departed this life, leaving the Orantor herein surviving him as the sole owner thereof.

Together with the buildings and improvements thereupon erected, made or being and all and every the rights, alleys, ways, waters, privileges, appurtenances and advantages, to the same belonging, or anywise appertaining. To Have and To Hold the said lot of ground and premises, above described and mentioned, and hereby intended to be conveyed; together with the rights, privileges, appurtenances and advantages thereto belonging or appertaining unto and to the proper use and benefit of the said HENRY R. WAINWRIGHT, 3rd. '- - -And the said part y of the first part hereby covenant that she not done or suffered to be done any act, matter or thing whatsoever, to encumber the property hereby conveyed; that 8 he will warrant specially the property granted and that 8 he execute such further assurances of the same as may be requisite. Witness the hand and seal of said grantor TEST: State of Maryland, Howard County , to wit: I HERENY CERTIFY, That on this fauttenth day of July , 1965 , before me, the subscriber, a Notary Public of the State of Maryland, in and for Howard County - - , personally appeared Sarah Graham Wainwright, widow, known to me (or satisfactorily proven) to be the person(a) whose name(s) is/acc subscribed to the within instrument and acknowledged that she executed the same for the purposes therein contained, and in my presence signed and scaled the same. IN WITHESS WHEREOF, I hereunto set my hand and My Commission expires: Received for record 1UL 26 1965 at /2:53

Same day recorded and examined per

o'olook P. H.



# LIBER 547 PAGE 343

NO CONSIDERATION This Deed, Made this

day of December

in the year one thousand nine hundred and seventy

by and between

SARAH 'G. WAINWRIGHT, Widow

, of the first part, and

JAMES TIMKO and SARAH LOUISE TIMKO, his wife

of the second part.

Witnesseth, that in consideration of the sum of Five Dollars (\$5.00) and other good and valuable considerations the receipt of which is hereby acknowledged,

the said SARAH'G, WAINWRIGHT, Widow

does hereby grant and convey unto the said James Timko and Sarah Louise Timko, his wife, As tenants by the entireties, the survivor of them, the

heirs and assigns, of said survivor,

in fee simple, all that lot(s) of ground, situate, lying and being in

the Fifth Election District of Howard County, according to survey made by Claude M. Skinner, Jr., Registered Professional Engineer on July 24, 1970.

, State of Maryland, and described as follows, that is to say:---

Beginning for the same at a point in the center of a thirty foot wide right-of-way now used in common with others, the said point being at the end of the fourth or North 11 degrees 18 minutes East 370,10 foot line of that land which by deed dated April 28, 1950 and recorded among the Land Records of Howard County in Liber No. 216, folio 490, etc., was granted and conveyed by Henry R. Wainwright, Jr. and Sarah G. Wainwright, his wife, to John L. Carter and wife, and running reversely with a part of the said fourth line and with the said roadway, as now surveyed.

- (1) South 03 degrees 25 minutes West 208.00 feet to a point, thence leaving the said roadway with the first of six lines of division now made and passing over an iron pipe now set on the West side of the said road,
  - (2) 'South 82 degrees 15 minutes West 645.00 feet to an iron pipe now set,
- (3) North 03 degrees 25 minutes East 295.00 feet to an iron pipe now set in an existing fence, thence running with the said fence,
- (4) North 24 degrees 41 minutes East 160.00 feet to an iron pipe now set, thence leaving said fence,
  - (5) North 84 degrees 28 minutes East 367.98 feet to an iron pipe now set,
  - (6) South 03 degrees 25 minutes West 208.00 feet to an iron pipe now set,
- (7) North 82 degrees 15 minutes East 215.00 feet, passing over an iron pipe now set on the West side of the aforementioned roadway, to the point of the beginning, containing 5.029 acres of land, more or less,

# LIBER 547 PAGE 344

Together with the use of a thirty foot wide roadway heretofore allowed which is more particularly described as follows:

Beginning for the same in the center of the thirty foot wide right-of-way for use-in-common with others, the said point being at the end of the first line of the land hereinbefore described and running with the five following courses and distances,

(1) South 03 degrees 25 minutes West 162.28 feet to a point in the center of the said road, thence running reversely with the third and the second lines of the aforementioned conveyance to Carter,

(2) South 25 degrees 23 minutes East 239,20 feet to a point in the said road, thence running with the Northern margin of the said roadway the three following courses and distances,

(3) South 88 degrees 57 minutes East 566.50 feet to the end of the second or South 33 degrees West 646.60 foot line of that land which by deed dated July 18, 1941 and recorded among the Land Records in Liber No. 171, Folio III, etc., was granted and conveyed by John J. Miller and Frances L. Miller, his wife, to Paul E. Johnson, thence running with the third and the fourth lines of the said conveyance to Johnson and with the said road margin,

(4) South 38 degrees 34 minutes East 337.13 feet,

(5) South 83 degrees 55 minutes 15 seconds East 379.00 feet to the Western edge of the forty foot wide right-of-way of Maryland State Route No. 108.

BEING a part of the secondly described parcel of land, which by deed dated October 6, 1944 and recorded among the said Land Records in Liber No. 183, Folio 27, etc., was granted and conveyed by John J. Miller and Frances L. Miller, his wife, to Henry R. Wainwright; Jf! and Sarah G. Wainwright, his wife. The said Henry R. Wainwright departed this life on February 4, 1961. The said Sarah Louise Timko being the daughter of Sarah C. Wainwright and the deceased, Henry R. Wainwright.

## LIBER 547 PAGE 345

Together with the buildings and improvements thereupon erected, made or being and all and every the rights, alleys, ways, waters, privileges, appurtenances and advantages, to the same belonging, or anywise appertaining.

To Have and To Hold the said lot of ground and premises, above described and mentioned, and hereby intended to be conveyed; together with the rights, privileges, appurtenances and advantages thereto belonging or appertaining unto and to the proper use and benefit of the said James Timko and Sarah Louise Timko, his wife, as tenants by the entireties, the survivor of them, the

heirs and assigns, of said survivor

in fee simple.

1

And the said part y of the first part hereby covenant that she not done or suffered to be done any act, matter or thing whatsoever, to encumber the property will warrant specially the property granted and that she hereby conveyed; that she execute such further assurances of the same as may be requisite.

Witness the hand and seal of said grantor

TEST: Sarah G. Wainwright [SEAL]

[SEAL]

to wit: Howard County State of Maryland,


1970 . I HEREBY CERTIFY, That on this 4th day of December before me, the subscriber, a Notary Public of the State of Maryland, in and for Sarah G. Wainwright, Widow , personally appeared **Howard County** 

known to me (or satisfactorily proven) to be the person(s) whose name(s) is/are subscribed to the within instrument and acknowledged that s h e executed the same for the purposes therein contained, and in my presence signed and sealed the same.

IN WITNESS WHEREOF, I hereunto set my hand and official seal.

Estelle R. Malloy Notary Public Mail & R. S. Malloy, atty

REC'D. FOR RECORD BEC 29 1979 AT AT AT CHAIN A ... SAME DAY RECORDED & EX'D PER C. MERRITT PUMPHREY, CLK.



- INDIVIDUAL GRANTOR AND

### NO CONSIDERATION

This Deed, Made this

lst

day of April

in the year one thousand nine hundred and seventy four , by and between

SARAH G. WAINWRIGHT, widow,

, of the first part, and

TERRY LEE WAINWRIGHT DEAN and WILLIAM IRVIN DEAN, her hysband,

of the second part.

Witnesseth, that in consideration of the sum of Five Dollars (\$5.00) and other good and valuable considerations, the receipt of which is hereby acknowledged,

the said Sarah G. Wainwright

APR 17-74 A \$24579 \*\*\*\*\*10.50

does hereby grant and convey unto the said Terry Lee Wainwright Dean and William Irvin Dean, her husband, as tenants by the entireties, the survivor of them, the

heirs and assigns, of said survivor,

in fee simple, all that parcel or lot(s) of ground, situate, lying and being in

according to a survey dated 3/11/71, by Fifth District, Howard County, State of Maryland and described as follows, that is to say:

Beginning for the same at an iron pipe heretofore set at the end of the third or North 03 degrees 25 minutes East 295.00 foot line of that land, which by deed dated December 1, 1970 and recorded among the Land Records of Howard County in Liber No. 517, folio 313, etc., was granted and conveyed by Sarah G. Wainwright, widow, to James Timko and Sarah Louise Timko, his wife, and running reversely with the said third line and a straight line projection thereof. as now surveyed.

third line and a straight line projection thereof, as now surveyed,
(1) South 03 degrees 25 minutes West 376.39 feet, passing over an iron pipe now set on the northern margin of a twenty foot wide right-of-way now allowed for use-in-common to a point in the center of the said right-of-way, thence running with the centerline of the said right-of-way the five following courses and distances,

- (2) South 87 degrees 23 minutes West 230.63 feet,
- (3) North 76 degrees 38 minutes West 94.27 feet,
  (4) North 53 degrees 53 minutes West 57.17 feet,
- (5) North 23 degrees 48 minutes West 127.33 feet,
  (6) North 02 degrees 25 minutes West 176.11 feet, thence leaving the said road with the first of four lines of division now made and passing through the center of the stone gate post standing on the east side of the said right-of-way
- (7) South 89 degrees 56 minutes 57 seconds East 67.70 feet to the cornerpost of the existing fence,
- (8) North 70 degrees 45 minutes East 181.69 feet to an iron pipe now set, (9) North 08 degrees Oh minutes 26 seconds East 253.37 feet to an iron pipe now set,
- (10) South 82 degrees 43 minutes 39 seconds East 285.57 feet to an iron pipe now set on a straight line projection of the fourth line of the aforementioned conveyance to Timko, thence running reversely with the said projection run in reverse combination with the said fourth line to the origin thereof,

# LIBERT 677 FOLIO 176

(11) South 24 degrees 41 minutes West 260.00 feet to the point of the beginning, containing 5.000 acres of land, more or less,

TOGETHER WITH a twenty foot wide right-of-way now allowed for use-incommon with others, the centerline of which is more particularly described as follows:

BEGINNING FOR THE SAME at the end of the first line of the land herein described and running,

- (1) North 87 degrees 23 minutes East 31.80 feet,
- South 48 degrees 27 minutes East 104.92 feet,
- South 07 degrees 14 minutes West 95.08 feet, South 23 degrees 42 minutes West 39.08 feet,
- South 09 degrees 15 minutes East 35.66 feet,
- South 59 degrees 56 minutes East 64.94 feet,
- North 89 degrees 37 minutes East 316.18 feet, North 80 degrees 44 minutes East 165.42 feet,
- North 83 degrees 44 minutes East 113.23 feet, thence leaving the

centerline of the said twenty foot wide right-of-way,

- (10) North Ol degrees O3 minutes East 15.00 feet to the North edge of a thirty foot wide right-of-way heretofore allowed for use-in-common with others, the said point also being at the end of the second or North 81 degrees Ou minutes West 566-1/2 foot line of that land. which by deed dated April 28, 1950 and recorded among the said Iand Records in Liber No. 216, folio 190, etc., was granted and conveyed by Henry R. Wainwright, Jr. and wife, to John L. Carter and Alice D. Carter, his wife, thence running with the North edge of the said thirty foot wide right-of-way the three following courses and distances and reversely with the said second line of the said conveyance to Carter,
- (11) South 88 degrees 57 minutes East 566.50 feet to the end of the second or South 33 degrees West 646.60 foot line of that land which by deed dated July 18, 1941 and recorded among the said Land Records in Liber No. 171, folio 111, etc., was granted and conveyed by John J. Miller and Frances L. Miller, his wife, to Paul E. Johnson, thence running with the third and the fourth lines of the said conveyance to Johnson and with the said road margin,

(12) South 38 degrees 34 minutes East 337.13 feet,
(13) South 83 degrees 55 minutes 15 seconds East 379.00 feet to the Western edge of the forty foot wide right-of-way of Maryland State Route No. 108.

BEING a part of both the firstly and the secondly described parcels of land, which by deed dated October 6, 1944 and recorded among the said Land Records in Liber No. 183, folio 27, etc., was granted and conveyed by John J. Miller and Frances L. Miller, his wife, to Henry R. Wainwright, Jr. and Sarah G. Wainwright, his wife.

## 』. 10877 F0L10177

Together with the buildings and improvements thereupon erected, made or being and all and every the rights, alleys, ways, waters, privileges, appurtenances and advantages, to the same belonging, or anywise appertaining.

To Have and To Hold the said lot of ground and premises, above described and mentioned, and hereby intended to be conveyed; together with the rights, privileges, appurtenances and advantages thereto belonging or appertaining unto and to the proper use and benefit of the said. Terry Lee Wainwright Dean and William Irvin Dean, her husband, as tenants by the entireties, the survivor of them, the

heirs and assigns, of said survivor!

in fee simple.

And the said party of the first part hereby covenants that sike has not done or suffered to be done any act, matter or thing whatsoever, to encumber the property hereby conveyed; that ske will warrant specially the property granted and that ske will execute such further assurances of the same as may be requisite.

Witness the hand and seal of said grantor

TEST:

Sarah G. Waimmight

[SEAL]

State of Maryland, Howard County

, to wit:

I HERREY CERTIFY, That on this lst day of April , 1971;
before me, the subscriber, a Notary Public of the State of Maryland, in and for the County
aforesaid , personally appeared Sarah G. Wainwright

known to me (or satisfactorily proven) to be the person(n) whose name(n) is/are subscribed to the within instrument and acknowledged that she executed the same for the purposes therein contained, and in my presence signed and sealed the same.

IN WITNESS WHEREOF, I hereunto set my hand and official seal.

My Commission expires:

failed to

Regarded D. My alloy by